Manuherikia Catchment Water Strategy Group (MCWSG)

Feasibility Study

Water Quality and Nutrients

23 June 2014

Ian Lloyd (Golder), Natalie Watkins – (AgResearch)



Farming, Food and Health. First ™ Te Ahuwhenua, Te Kai me te Whai Ora. Tuatahi



Feasibility Study Overview

- MCWSG is currently undertaking a feasibility level study of the Manuherikia River catchment to provide water storage and distribution for irrigation.
- October 2013 a group led by Golder commissioned to undertake four components of the feasibility study:
 - 1. Geotechnical and engineering;
 - 2. Environmental;
 - 3. Water allocation, planning and RMA;
 - 4. Economic and commercial (Compass Agribusiness/Rational).
- Aqualinc hydrological component.
- Feasibility study is to be completed later this year.



Feasibility Study Overview

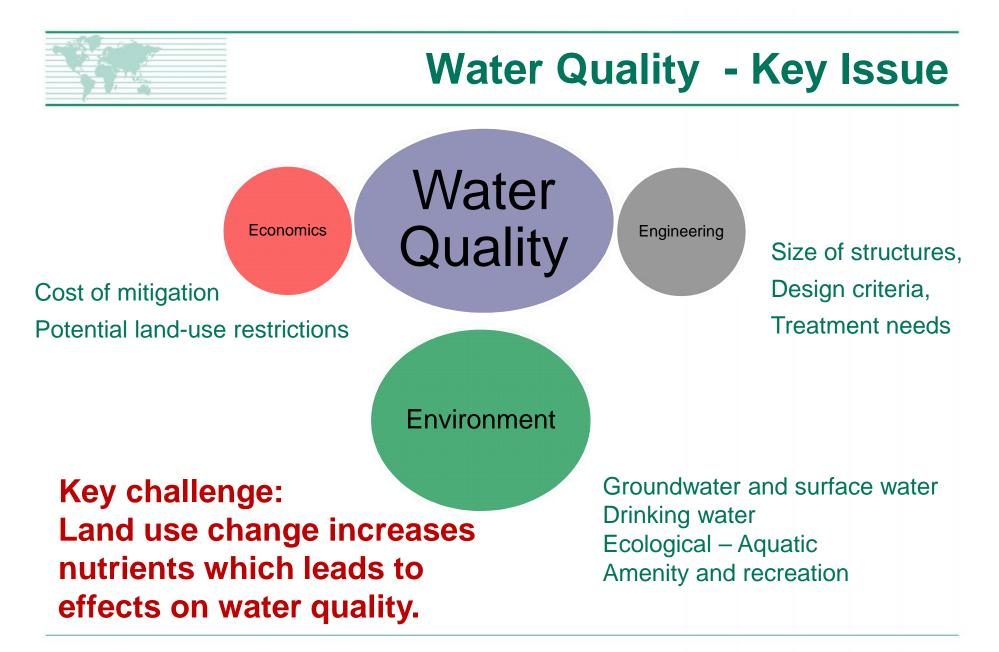
• Feasibility study considering 5 Options:

<u>Options 1-3</u> Small, medium and large increases in the storage capacity of Falls Dam. Upper - mid catchment focus Small - improved reliability to Blackstone and Omakau Main Race (6,500 ha) Medium + Dunstan Creek improved reliability (9,000 – 13,000 ha irrigation) High + Lauder and Thomson creek improved reliability (21,000 ha irrigation)

<u>**Option 4**</u> Efficient water distribution systems to deliver irrigation water from the Falls Dam, status quo – lower catchment focus increased irrigation in Galloway and MIS.

Option 5 The proposed Mt Ida Dam and associated distribution system, (2,000 ha new irrigation)









Land use change Increased nutrients

Water quality effects

- Irrigation increases production
- More stock
- Increased intensity
- More stock/higher
 intensity increased
 nutrients increased
 risk of leaching
- High soil moisture increases drainage and runoff.
- Water in the soil ends up in the groundwater and surface water systems





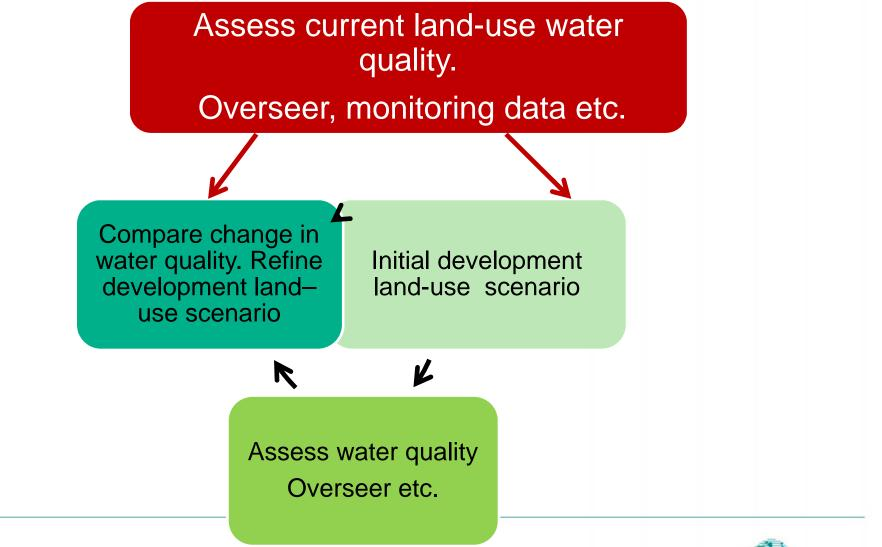
Assessing water quality effect

- Use Overseer to assess what happens at the soil level.
- Use hydrological models to assess transport through the groundwater and surface water system systems.
- Current water quality generally pretty high.

• Challenge for feasibility study is to develop a landuse scenario that is both viable (economically) and ensures water quality meets the plan.



Assessing water quality effect





OVERSEER[®] Nutrient Budgets Model





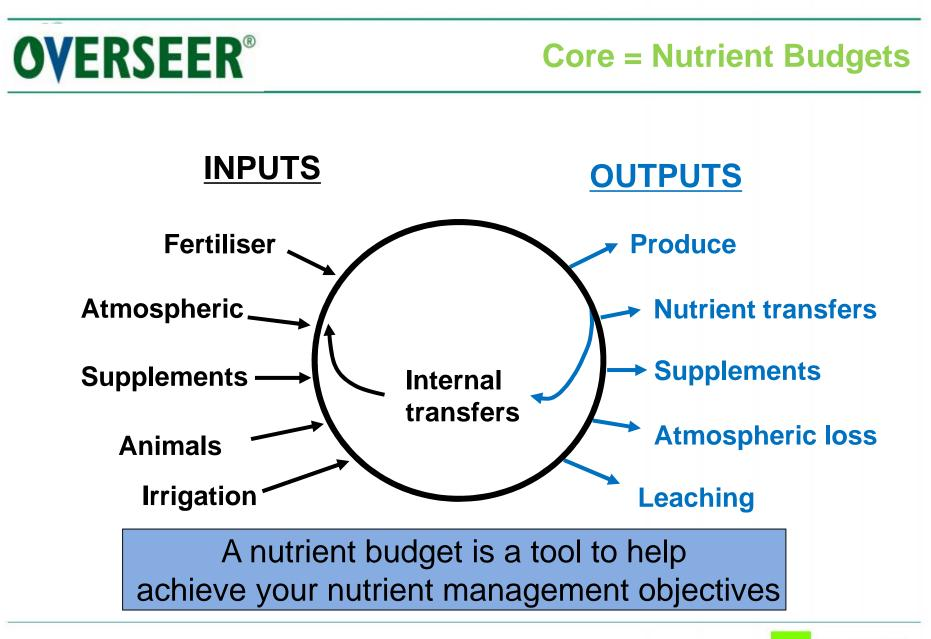
What is Overseer?

- Agricultural management tool to assist farmers and their advisors to examine nutrient use and movements within a farm to optimise production and environmental outcomes
- Computer model calculates and estimate nutrient flows and creates a nutrient budget
- Estimates off-farm nutrient losses:
 - N leaching / run-off
 - P run-off
 - Greenhouse gas emissions: CH₄, N₂O, CO₂



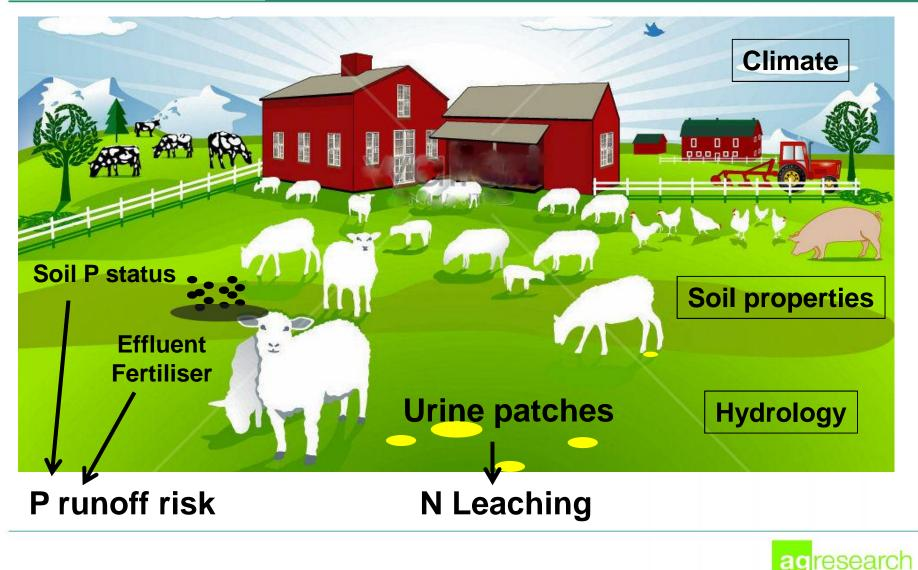
- Widely-used nutrient management tool
- Available free to use online
- The core of *Overseer* is a nutrient budget
- AgResearch, NZ and international research used to develop Overseer
- Calibrated to New Zealand farming and climatic conditions
- Uses include fertiliser recommendations, scenario testing, limit setting, and as a research and educational tool
- Continual development and wide contribution from stakeholders





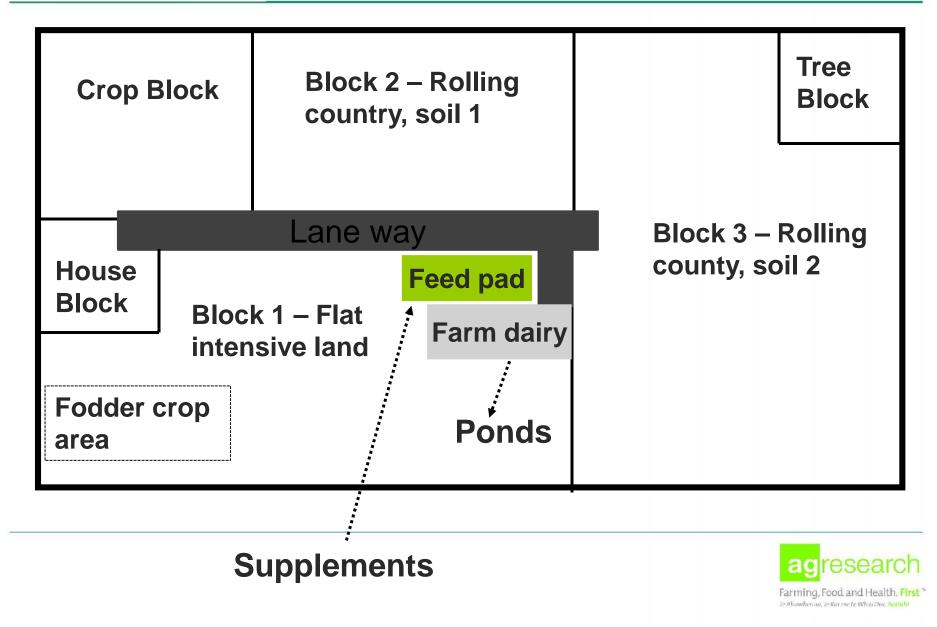


How does it work?



Farming, Food and Health. First * Te Ahuwhenaa, Te Kai me te What Ora, Tuatahi

OVERSEER® Data Entry: Think farm & block scales



Input Data

Farm scale:

- Location, block set up
- Animal stock numbers and production
- Supplements imported onto farm
- Structures present i.e. feed pads, standoffs and housing
- Effluent management system
- Use of nitrification inhibitors, areas of wetlands

Block scale:

- Topography, climate, soil information, drainage
- Pasture type
- Supplements made
- Fertiliser inputs and irrigation
- Effluent application management



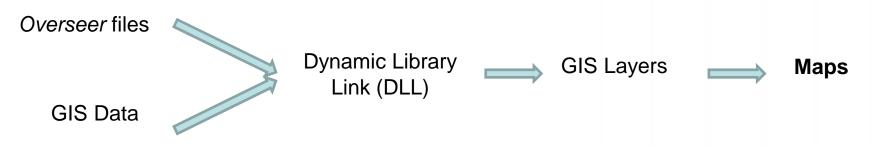
Most sensitive inputs

- Varies between nutrients and systems and the output being considered.
- In general:
 - a. Inputs that influence the size of **source** of a nutrient e.g. stocking rate, fertiliser inputs
 - b. Inputs that influence the **transport** of a nutrient e.g. soil, drainage, slope, climate



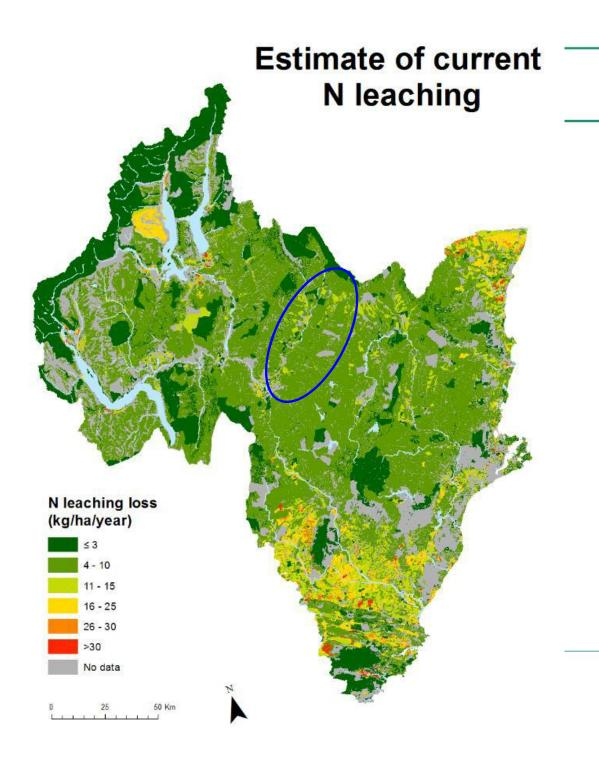
OVERSEER® Overseer modelling work in Otago

- AgResearch worked with ORC to develop two maps for the Otago Region.
 - Inherent N leaching susceptibility from urine N input
 - Estimates of N leaching under hypothetical scenario of current average land use



As part of the MCSWG feasibility study the process will be refined for Manuherikia catchment.

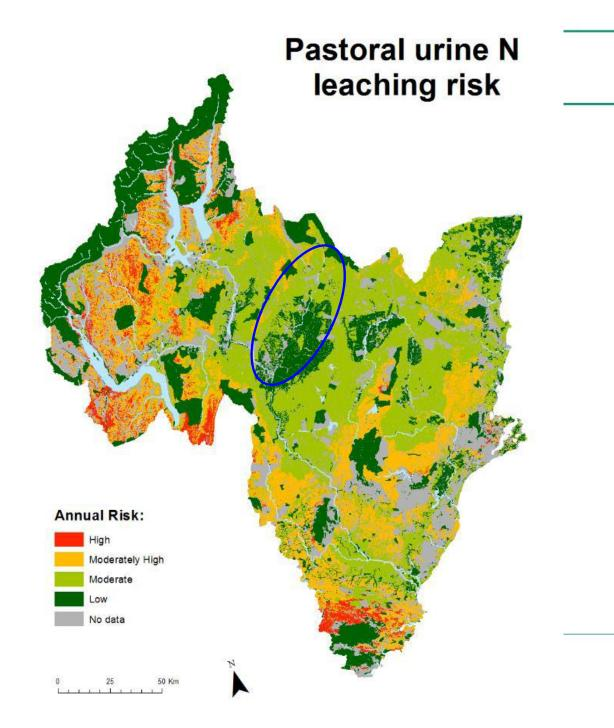




The blue circle approximately highlights the Manuherikia Catchment.

ORC Maps





The blue circle approximately highlights the Manuherikia Catchment.

ORC Maps

